MUNICIPAL REGISTER OF PROPERTIES DESIGNATED UNDER THE HERITAGE ACT







PREPARED BY:

HERITAGE NEWMARKET ADVISORY COMMITTEE

PLANNING & BUILDING SERVICES PLANNING DIVISION

TOWN OF NEWMARKET 395 MULOCK DRIVE PO BOX 328, STN MAIN NEWMARKET, ON, L3Y 4X7 <u>WWW.NEWMARKET.CA</u> PLANNING@NEWMARKET.CA 905.953.5321





	Dhata	Propert	y Address		D. L.	Type of	
No.	Photo	Street Number	Street Name	Legal Address	By-law	Building	Cultu
1		367	Botsford Street	Part of Lot Number 84 on the north side of Botsford Street, according to Plan Number 81,and as shown on Reference Plan filed in the Registry Office for the Registry Division of York Region as Number 65R- 1037 and designated thereon as Part One (1).	<u>1988-79</u> May 24, 1988	Residential	 Ontario Hoccentral gal Symmetric Central gal Principal e Windows of Building exoriginally h
2		384	Botsford Street	Part of Lot 11 on the south side of Botsford St, as laid down on registered Plan N. 20. Residentia		Residential	 Former ho who went Toronto. Architectu "suburbar Italianate
3		438	Botsford Street	Lot 45 and Part of Lot 58 of Plan 81 registered in the Land Registry Office; Lot 56 Plan 81 Newmarket; Part Lot 58 Plan 81 Newmarket as in R454078, Town of Newmarket.	<u>1992-106</u> July 20, 1992 <u>2005-44</u> April 25, 2005	Residential	 Constructed landowned for the relation of the rel

House with a medium-pitch gable roof – contains a gable – on a stone rubble foundation.

rical openings.

gable contains a Gothic window.

l entrance features a transom.

s display Z over Z sashes.

extended by a 1 ½ storey stuccoed tail, with a gable y having a decorative bargeboard.

home of Robert Simpson, a Main Street merchant, nt on to establish a successful department store in .

turally, this home is an early example of the an villa" and incorporates some elements of the se style.

cted for J. Caldwell, chair maker and prominent ner. Named "Liberty Hall" in recognition of support rebellion of 1837.

tructure with stucco cladding, blends symmetry of n architecture with elements of the Classical Revival

back tree at rear is 25 metres high with a diameter of and has a crown spread of 24.5 metres. Valued for y and finely grained wood – at least 200 years old, older than 300.

int role in early history of Newmarket.

No	Dhata	Propert	ty Address		By low	Type of	Cult
No.	Photo	Street Number	Street Name	Legal Address	By-law	Building	Cult
4		460	Botsford Street (Old Town Hall)	Lot 8 and Part Lot 9, Plan 13; Part Lot 62 and Part Lot 63, Plan 81, being PIN #03606-00024 (LT) in the Town of Newmarket, Regional Municipality of York.	<u>1999-120</u> October 4, 1999	Institutional	 Construct provide a meeting 1961 to h Two stor granite ru Roof is fl. the perint centre gat Reconstr Tall slenct sashes and
5		182	Church Street	Part Lot 2, Plan 31	<u>1983-35</u> March 8, 1983	Residential	Striking e architect
6		227	Church Street	Lots 67, 68 and 70 of Plan 81; Part of Lots 66, 72 and 79 of Plan 81, Town of Newmarket, Regional Municipality of York, known as 227 Church Street and 439 D'Arcy Street.	<u>2007-112</u> October 22, 2007	Institutional	 Construct One of the and was The churn with feat favoured late 1800 The churn faced with the Lake The brick Srigley Steeler S

ucted in 1882 to 1883 by Walter Page, contractor, to e a market for area farmers on the first floor and a g hall/theatre on the second floor. Addition added in b house the Town Police.

prey buff-brick building constructed on a random rubble foundation.

flat in the centre with a steep slope running around imeter except over the front door where there is a gable punctuated by a round opening.

tructed bell tower.

nder wooden windows on the second floor with 4x2 and circular heads on all sides of the building.

example of the 19th century picturesque Italianate cture.

ucted in 1883-1884.

the first Church of England parishes in York County as served by missionaries in 19th century.

urch and adjacent rectory complement one another eatures identified with gothic revival design – a style ed for residential and ecclesiastical building during the 00's.

urch is constructed of brick, wood, and stone, which is with courses of grey rock-faced limestone taken from the Couchiching area.

ck is from the Stickwood Brickyard once located on Street.

wer Bell was used to signal fires and now continues to different for weddings and funerals.

Ne	Dhata	Propert	y Address		Dulaur	Type of	Cultured Heritage Value and for Interest
No.	Photo	Street Number	Street Name	Legal Address	By-law	Building	Cultural Heritage Value and/or Interest
7		450	Davis Drive (Newmarket Train Station)	Block C according to Plan Number 78, being a Plan registered in the Registry Office.	<u>1987-110</u> July 20, 1987	Institutional	 Outstanding example of a late nineteenth century standard station embellished with picturesque detail. Design conforms to the Class 1 model devised by the Grand Trunk Railway Company. Steeply pitched roof with projecting eaves and three chimneys. Exterior is sheathed in board and batten, and is embellished in a high Victorian manner referred to as Stick Style. Interior is finished in Georgia Pine with cove ceilings. Visible reminder of the railway, which had a major impact on the development of the community.
8		75	Dawson Manor Boulevard (Formerly 17780 Yonge Street) (George Dawson House)	Part of Lot 97, Conc. 1, West of Yonge Street, Township of E.G., designated as Part 3,6 and 7, Plan 65R-18629, subject to A64849A and together with R718539; subject to EG15326, EG15329, Town of Newmarket.	<u>2004-112</u> July 19, 2004	Commercial	 Constructed for George Dawson in 1852. Rests on a rubble stone foundation and has a gable roof with return eves. Clad in narrow Clapboard with moulded corner boards. Principal Façade has a centre door with sidelights and is flanked by French windows. The windows are multi-paned.
9		79	Dawson Manor Boulevard (Formerly 17720 Yonge Street) (Dawson Manor)	Part of Lot 97, Conc., 1, West of Yonge Street, Township of EG, Designated as Part 3, 6 and 7, Plan 65R-18629, subject to A64849A and together with R718539; subject to EG 15326, EG15329, Town of Newmarket.	<u>2004-110</u> July 19, 2004	Commercial	 Constructed between 1830 and 1837 for John Dawson, a prominent farmer, doctor and Justice of the peace. Two-storey square brick house rests on a rubble stone foundation and has a hip roof and prominent chimneys. Principal Façade has a centre door with fan transom and sidelights and is flanked by French windows. Multi-paned windows have broad brick voussoirs.

Na	Dhata	Propert	y Address		Dular	Type of	C. It
No.	Photo	Street Number	Street Name	Legal Address	By-law	Building	Cult
10		83	Dawson Manor Boulevard (formerly 17850 Yonge Street) (Bonshaw Farm House)	Part of Lot 97, Conc. 1, West of Yonge Street, Designated as Part 3, Plan 65R-25551, Town of Newmarket.	<u>2004-108</u> July 19, 2004	Commercial	 Construct Irving, a pand a me Two-stor foundation Principal sidelights Façade a supporte
11			Eagle Street (Eagle Street Cemetery Pioneer Burying Ground)	Part of Lot 87, Registered Plan 81, Town of Newmarket, Regional Municipality of York, being all of Lot 87, Plan 81 save and except that part of Lot 87, Plan 81 described as Part 2, Plan 65R 25303.	<u>2003-56</u> (cemetery) April 28, 2003	Institutional (Cemetery)	 Construct First Angarea serventiation Containspioneerses Contains pioneers establishing The cemperature 1863. Burials weights
12		310	Eagle Street	LT 3 S/S Eagle Street, PL 85 Newmarket; PT LT 3 N/S Andrew Street PL 85 Newmarket Confirmed by 65BA236; PT 2 65R8953; Town of Newmarket, Regional Municipality of York, Municipally known as 310 Eagle Street.	<u>2004-206</u> Dec 13, 2004	Residential	 It combination Common foundation Cruciform cross-gate common The struct Another ornament the front Original of who was early dat is built.

ucted between 1840 and 1841 for Jacob Aemelius a prominent farmer, warden of the District of Simcoe nember of the Legislative Council of Canada.

orey brick house clad in stucco rests on a rubble stone tion and has a hip roof and prominent chimneys.

al Façade has a centre door with fan transom and nts and is flanked by French windows.

also has a Classical portico with a pediment ted by four Ionic columns.

ucted in 1883-1884.

nglican Church in the central part of York Region, an erviced by Church of England missionaries in the early entury.

ns the remains of at least 120 of Newmarket's early rs, some of whom were prominent in the shment of the Town. Earliest burial was of Eli Beman).

metery was deeded to St. Paul's Anglican Church in

were made as late as the early 1900s.

pines both Gothic Revival and Italianate styles.

odious brick house of two storeys, set on a stone tion.

rm in shape, with the chimney in the centre of its able roof. It is built with Stickwood buff brick in a on bond pattern.

ucture has distinct symmetry.

er distinguishing feature of the house is the ental woodwork used to decorate the gable ends and nt porch.

Il owner of the house was Brooks Howard Millard, as a descendant of Timothy Millard who, from an ate, owned much of the land upon which Newmarket

N	Dhata	Proper	ty Address		Durlaur	Type of	C. It
No.	Photo	Street Number	Street Name	Legal Address	By-law	Building	Cult
13		449	Eagle Street (Hollingshead House)	Part Lot 97, Plan 81, Newmarket; Part Block K, Plan 85, Newmarket Part 1 65R-1234, as confirmed by BA236 as R115553; subject to NE10608; Newmarket, Regional Municipality of York.	2008-50 August 18, 2008	Residential/ Commercial	 Example this part One-stor Plank control the appropriate of the appro
14		588	Gorham Street	Lot 18 S/S Gorham Street PL 25, Town of Newmarket, Regional Municipality of York as confirmed by 65BA237, municipally known as 588 Gorham Street.	<u>2006-44</u> Feb 27, 2006	Residential	 Property Gorham. Gothic R Two mai and a cer lancet or Addition A unique which ha window. dwelling
15		16860	Leslie Street South (Formerly 450 Leslie Street) (John Bogart House)	Part of Lot 31, Conc. 2 of the Township of Whitchurch, now in the Town of Newmarket.	<u>1987-40</u> March 9, 1987	Residential	 Construct Pennsylv creek net One of the and is and pioneers Two-stor rests on Simple very the area Bogartto century.

le of unique style of construction that developed in rt of Upper Canada in the early 1800's.

orey farmhouse.

construction – walls were erected by placing planks of propriate length and thickness, side by side, then ng similar planking to cover where the first row , and then applying wooden siding to finish the or as in conventional frame work as required to 't the roof.

ty was originally part of the land holdings of Eli n.

Revival style popular in 19th Century.

nain floor windows on either side of the entrance way central, steep gable or dormer which highlights a or arched window on the upper floor.

ons have been made to the house by various owners.

ue feature of the house is the stained glass window, has been installed in the front, upper floor lancet w. The window is from the same time period as the ng.

ucted in 1811 for John Bogart, a Quaker pioneer from Ivania who operated a saw mill and grist mill on the near the house.

the earliest dwellings extant in the Newmarket area an example of the second dwelling constructed by rs having been preceded by a log structure.

torey frame dwelling, clad in narrow clapboard, which on a stone rubble foundation.

vernacular dwelling constructed only nine years after ea was settled, is one of the few reminders that town was a significant centre in the early nineteenth y.

No.	Photo	Propert	Property Address		By-law	Type of	Cultural
NO.	FIELD	Street Number	Street Name	Legal Address	Dy-law	Building	Cultural
16		154	Lorne Avenue (Lazenby House)	Part Lot 10 and Part Lot 11; Plan 55 Newmarket as in Instrument No. R733294; Town of Newmarket, Regional Municipality of York.	<u>2008-72</u> October 27, 2008	Residential	 The Lazenby H residence cons rubble foundat The basement The low slung l characteristic of The entrance is protected with The dormer feat dormer and is square stone of The windows of casement wind after its initial Some of the ex sills.
17		170	Lorne Avenue	Part of Lot 29, according to Plan 48 and Part of Lot 12, according to Plan 55, registered in the Land Registry Office for the Registry Division of York Region, more particularly defined in Plan 65R-2947.	<u>1992-105</u> July 20, 1992	Residential	 Architectural ra Rogers and wa McCaffrey. 2 ½ storey dwe with the 20th C Brick and fram and stone trim All elevations c some with wood Central portion roof with a gab tall chimney or
18		247	Lorne Avenue	Lt 5 PL 98 Newmarket; Lt 4PL 98 Newmarket Except R147336, PT 1, 65R-8630, R531274, PT 1, 65R9011, R637747, PTS 1 to 4, 65R21283, PTS 1 to 4, 65R383, B15147B & B45559B; PT LT 6 PL 98 Newmarket as in NE8351; Town of Newmarket Regional Municipality of York.	<u>2005-43</u> April 25, 2005	Institutional	 Constructed in Well preserved architecture. Named after D practice on Ma County. Also a prominent acti interest in lear Cornerstone of Justice of the S

zenby House built in 1917 is a one and one half storey nee constructed of red brick and features a stone foundation.

sement does not extend under the whole house.

v slung hipped roof with wide overhang is a direct teristic of the craftsman style.

trance is centered on the three bay façade and is ted with a projecting gable dormer.

rmer features fish scale shingles to finish the exposed r and is supported by a simple architrave with larger stone columns.

ndows on the principal façade feature simple, slender ent windows with concrete sills that have been added s initial construction.

of the existing windows remain along with their stone

ectural reasons: constructed in 1887 – 89 for Levi and was updated in 1926 for William Andrew frey.

rey dwelling, which incorporates elements identified e 20th Century Edwardian Classicism.

nd frame structure with stucco cladding and wood one trim.

vations contain rectangular and segmental windows, vith wooden louvered shutters.

I portion of the building is covered by a truncated hip th a gable on the east face and a gabled dormer and a mney on the west. ucted in 1923-24.

reserved example of early 20th century school

after Dr. Stuart Scott who established medical e on Main St. in 1889 and served as Coroner for York Also a former elementary school teacher – ent active member of community with life-long t in learning and educating.

stone of school laid by Sir William Mulock, Chief of the Supreme Court of Ontario.

Na	Dhata	Propert	y Address		Dulau	Type of	C. I
No.	Photo	Street Number	Street Name	Legal Address	By-law	Building	Cult
19		587	Lydia Street	Lot 3, and Westerly twenty feet of perpendicular width throughout from to rear of Lot 4, on the North side of Lydia Street, according to Registered Plan Number 85.	<u>1990-145</u> July 23, 1990	Residential	 Well pre ½ storey The stuc once cov siding. A unique frontispi beneath bargebox The fron blind sid segment casement
20		365	Main Street North	Part Lot 4, Concession 2	<u>1982-100</u> Nov 1, 1982	Residential	 Brooks H Farm, is land nea develope latter pa House, d gate are building Heritage bargebo pilasters which th capitals of turned p chimney
21	ILESBY MEMORIAL COLICIES DE CONTRACTOR DE CO	93	Main Street South	Part of Lots 86 and 87, Plan 22, Town of Newmarket, Regional Municipality of York.	<u>2006-95</u> June 12, 2006	Commercial	 Example for comr Originall clad with the build in its day Originall known a Likely on continue

Itural Heritage Value and/or Interest reserved example of an early Ontario house with its 1 ey plan, centre gable, and balanced openings. iccoed frame structure, the south façade of which was overed in clapboard, is currently clad in insulbrick le feature of the dwelling is the projecting piece on the south façade which rises 1 ½ storeys th the centre gable with its decorative wooden oard and king post. ntispiece contains the principal entrance which has idelights and transom, and in the half storey, a ntal headed window with an eared surround and ent sashes. Howard's farm residence, which he named Sunny Hill s significant as a prominent reminder, on a height of ear and visible from Main Street North, of agricultural pment of the area from the early 19th century to the part of the 20th century. dating from 1850, together with fence and entrance e well preserved examples of farm residential g techniques and architectural style - Ontario House.

ge elements include: centre gable with its decorative oard and apex trefoil; door with its side lights, simple rs and bold entablature; the returned eaves below there is a molded frieze board supported by doric s on the building corners; bell-cast veranda with posts; window sashes with 6 over 6 panes; the end eys and kitchen wing with a 2 bay shed.

le of the "Boom Town" style of architecture popular nmercial buildings in mid to late 19th Century.

Ily built of rough cast, the building was subsequently th more expensive pressed siding, which remains on Iding and was more expensive and considered stylish ay.

illy established as a marble works in the mid 1860's; as the Luesby Monument Works.

one of the oldest businesses in Newmarket that ue to operate at its original location.

Ne	Dhata	Propert	ty Address		By law	Type of	Cult
No.	Photo	Street Number	Street Name	Legal Address	By-law	Building	Cult
22		115-117	Main Street South	Lot Numbers 93, 94, 99 and 100 together with that land in the unnumbered lot which lies between the first two mentioned Numbered lots and the last two mentioned number lots according to a Plan Number 222 registered in the Registry Office.	<u>1988-143</u> October 3, 1988	Residential	 Built in 18 Marsden, The build Robertso who lived Brick resi style of a cube-sha height. Windows wooden s Open sing decorativ rooftop.
23		127-135	Main Street South	Lot 17, Plan 81 together with the west part of Lot 1 of Plan 15 as set out in Survey 65R-3111, both Plans and Survey being Registered in the Registry Office.	<u>1989-13</u> Jan 9, 1989	Institutional	 Built in 18 Christian Victorian Built in a covered b Entrance polygona Varied wi ribbon, ro filled with With its p remains a
24		134	Main Street South (Former Registry Office, North York)	Lot 39 according to Plan 81 and the south part of Lot 12 according to Plan 222 as specified in a survey prepared by Born, Cavell and Topham dated June 24, 1942, both Plans being Registered and the survey deposited in the Registry Office.	<u>1987-72</u> May 4, 1987	Institutional	 Finely def construct A single s records a The struct foot thick brick and bars and Built in th front gab stone drip classical of entrance

1873 by John W. Hughes and sold to John W. en, a local businessman.

ilding is more closely associated with Thomas Jaffery son, a lawyer and Mayor of Newmarket (1894-1896) ed in the house prior to purchasing the site in 1896.

esidence is an excellent example of the Italianate Villa f architecture. The style is evident in the two-storey haped plan with two adjoining wings identical in

ws display segmental arch openings with louvered n shutters.

ingle-storey wooden porches with turned posts and tive woodwork under the eaves, and crenellated o.

1874 - 3rd church construction in Newmarket by the an denomination – finely embellished example of High an Gothic Revival.

a Latin cross plan, resting on a stone plinth, and is d by a steeply pitched gable roof.

ce tower is centred on the façade and rises to a nal steeple displaying decorative windows.

window shapes, which include pointed arch, lancet rose, circular, quatrefoil, and segmental – all are ith stained glass.

s prominent location and high spire, the church s a dominant landmark in the Town's skyline.

detailed example of a unique building type ucted in 1884

e storey structure; it was a repository for land title s and registers of births, deaths and marriages.

ucture was designed to be fire-proof. It features twoick brick walls resting on a stone foundation, with a nd mortar ceiling, slate roof and iron doors, window ind window sills.

the formal Classic Revival style, the design features a able plan with an implied pediment across the façade, drip labels and keystones over doors and windows, al detailing through decorative brickwork, a projecting ce and two paired chimneys in the gable peak.

Ne	Photo	Propert	y Address		Bullow	Type of	Cultural Heritage Value and/or Interest
No.	Photo	Street Number	Street Name	Legal Address	By-law	Building	Cultural Heritage value and/or interest
25		178-180	Main Street South	Lot 49, on the west side of Main Street, Plan Number 81, in the Town of Newmarket, in the Regional Municipality of York.	<u>1995-57</u> May 1, 1995	Institutional	 Designed in the Italianate style – constructed between 1914 and 1915 with a major addition built in 1956 (mostly cosmetic). Representative of the broad range of DPW's contemporary work on post offices in scale, form, layout, materials and placement of services. Well-designed and prominent building whose stylistic elements single it out as a rare example among contemporary post offices, and a unique element in the local context. The building is a prominent local landmark, while the bell has always functioned as the town bell.
26		1080	Meadow Lane (Formerly 380 Leslie Street North)	Lot 22, Plan 65M-3635	<u>2003-142</u> Oct 14, 2003	Residential	 1 1/2 story residence with vertical planks on stone rubble foundation. Gable roof. Covered front veranda with bell-cast roof. Early vernacular farmhouse with restrained ornamentation. Doric (Greek-like) columns across façade.
27		324	Millard Avenue	Lot 7, Plan 55, Town of Newmarket, Regional Municipality of York.	<u>2006-63</u> April 24, 2006	Residential	 Originally purchased by Robert Schmidt, the manager of the Office Specialty Manufacturing Company Ltd, in 1921. At that time, and until the mid-1970s the office Specialty was a major source of employment for the Town's residents and responsible for local growth and economic prosperity. One and a half storey dwelling exemplifies the key elements of the prairie craftsman style also known as the "modern" style of housing, which was popular throughout North America until the 1930s. The emphasis on simplicity and modernism is enhanced through details such as the use of coloured glazing, geometric door designs and leaded windows which is a major feature of the house as most of the windows are original. Some windows contain stained glass. Dwelling has a gable and hipped roof combination, enhanced with a large central dormer at the front of the house and smaller dormers on each of the remaining sides.

Disclaimer: Please consult the approved designation by-law for further information

Nic	Dhata	Propert	ty Address		De laur	Type of	Cult
No.	Photo	Street Number	Street Name	Legal Address	By-law	Building	Cult
28		336	Millard Avenue	Part Lots 5 and 6, Plan 55 and Part Lot 40 Plan 31, Town of Newmarket in the Regional Municipality of York.	<u>2010-48</u> June 21, 2010	Residential	 An example Newmark Built in 19 contractor the early
29		339	Millard Avenue	Part Lot 4, Plan 81 Newmarket; Part Lot 21 Plan 107A Newmarket as in R682164; Newmarket.	<u>2007-34</u> March 26, 2007	Residential	 The hous 1912-13, the Edwa during th of the his original n Mr. Stode located a 1935. Un shelter an Newmark
30		896	Mulock Drive (Stickwood House)	Part of Lot 9, Registered Plan 81, more particularly described as Part 3, Plan 65R-13765, in the town of Newmarket, in the Regional Municipality of York. Part of Block F, Plan 262, more particularly described as Part 7, Plan 65R1600, in the Town of Newmarket, in the Regional Municipality of York	<u>1998-59</u> June 15, 1998	Residential (Now on Recreational Lands)	 Construct and farm supplied century. 1 1/2 stor style. I-shaped Mulock fa 4-bay faç 2 over 2 v Tail wing owners; t Cross-gat windows. Two large

mple of residential Edwardian Architecture in arket.

1910 by a local prosperous leading building ctor and occupied as his residence until his death in ly 1940's.

use, which was built by Thomas David Stoddart in 3, is an excellent example of the principal features of wardian style of architecture, which was popular the early 20th century and is a continuing reflection historical character of the Town of Newmarket's I neighbourhoods and built heritage.

oddart managed the Industrial Home, which was I at the corner of Yonge and Eagle Street from 1919 to Jnder Stoddart's direction, the home provided food, and support to the less fortunate and needy in arket and the surrounding community.

ucted in 1885 for William J. Stickwood – brick maker rmer. Mr. Stickwood owned a brick yard, which ed construction material for many buildings in the 19th y.

torey residence built in the Gothic Revival farmhouse

ed floor plan and gable roof with centre gable on the < façade.

açade with arched windows; front door on side.

2 windows with shutters.

ng was constructed much earlier by the pervious farm s; the Bogarts.

gabled roof with a centre gable above the front ws.

rge chimneys adorn the residence.

No	Dhata	Propert	y Address		Dulau	Type of	Cultural Havitage Value and far Internet
No.	Photo	Street Number	Street Name	Legal Address	By-law	Building	Cultural Heritage Value and/or Interest
31		400	Park Avenue (King George School)	Lots 3, 4, 5, 18, 19, 20 and 21, according to a Plan registered in the Land Registry Office – save and except thereout and therefrom that portion of said Lots 3, 4, and 5, Plan 31, designated as Part 13, on a Plan of Survey deposited in the said Registry Office as R.S. 224, which parcel of land was conveyed to the Tawn of	<u>1986-149</u> October 20, 1986	Institutional	 Well preserved example of early twentieth century public school architecture. Built on the site of an earlier school, both of which served the primary grades. Projecting two storey entrances, with exterior stairways, sided in limestone block to match the foundation, are on each of the Victoria and Park facades. Entrance bays have concrete quoins and ornamental projections above the flat roof of the building. Top of the walls of this square building incorporate decorative moulding and brick banding.
32		220	Prospect Street	the Town of Newmarket. Lot 9 on the west side of Prospect Street according to a Plan Number 85 registered in the Registry Office save and except that Part of Lot 9 on the west side of Prospect Street, as shown on Registered Plan 85, see by-law for additional information.	<u>1988-78</u> May 24, 1988	Residential	 Corners of the building have quoins simulated in brick. Excellent example of transitional architecture illustrating the evolution from picturesque Queen Anne styling to the Foursquare House. 2 ½ storey structure with clapboard siding, resting on a rubblestone foundation. Features symmetrical and asymmetrical arrangements of openings on the various exterior surfaces. Banding in the form of decorative shingles between the first and second storey, and a cornice with dentils provide visual relief to the height of this structure. Full-length open veranda with gable roof and balustrade composed of latticework on the front façade with decorative turned posts and bargeboard. An example of "Carpenter Italianate" construction that was
33		221	Prospect Street	Part lot 2 e/s Prospect Street Plan 85 Newmarket; Part Lot 3 e/s Prospect Street Plan 85 Newmarket; Part Lot 4 e/s Prospect Street Plan 85 Newmarket; Part Lot 1 n/s Lydia Street, Plan 85 Newmarket as in R689279, Town of Newmarket in the Regional Municipality of York, in the province of Ontario.	<u>2009-99</u> Dec 14, 2009	Residential	 very popular in Ontario between the 1840's and 1870's that was copied from pattern books by local master carpenters from local materials. The house was built by John W. Marsden, a local mill owner and prominent figure in the business and social circles of Newmarket in the period from about 1850 until his death in 1878.

Ne	Dhata	Proper	ty Address		Du laur	Type of	Cult
No.	Photo	Street Number	Street Name	Legal Address	By-law	Building	Cult
34		505	Queen Street (North of) between Main Street and Charles Street (Radial Arch)	Part of Lot 9, Registered Plan 81 more particularly described as Part 3, Plan 65R13765,in the Town of Newmarket. Part of Block F, Plan 262, more particularly described as Part 7, Plan 65R01600, in the Town of Newmarket.	<u>1997-37</u> March 17, 1997	Infrastructure	 Provincia concrete Built in 1 Company An outsta One of the 1979 by the Region C
35		605	Srigley Street (Stickwood Brickyard and Wetlands)	FIRSTLY, All of the lands comprising PIN 03611- 0210 (LT) more particularly described as: Unnamed Road Plan 22, Newmarket being Charlotte Street; Newmarket SECONDLY, All of the lands comprising PIN 03611- 0202 (LT) more particularly described as: Part Lot 1 North Side of Srigley Street, Plan 113 Whitchurch, Part 3, Plan 65R-670; Newmarket THIRDLY, All of the lands comprising PIN 03611- 0440 (LT) more particularly described as: Block A Plan M-24, Parts 1, 2 and 3 Plan D978; Newmarket FOURTHLY, All of the lands comprising PIN 03611-0441 (LT) more particularly described as: Part Lot 1 North Side of Srigley Street, Plan 113 Whitchurch, Part 7 Plan D978; Newmarket.	2008-57 October 15, 2008	Open/Green Space (Formerly Commercial/ Industrial)	The Stick north sid allowanc heritage brick man that after Main Stre decreed construct the highe ecologica of the sm bur (whit

cially significant – one of the earliest reinforced te arches in Canada.

1909 by the Toronto and York Radial Railway ny.

standing example of modern functional bridge design.

f the few of its kind, the Railway Arch was preserved in by the Town of Newmarket and the Lake Simcoe Conservation Authority.

ickwood Brickyard and the Wetlands located on the side of Srigley Street, just east of an unopened road once (Charlotte Street) is significant for cultural ge value or interest because it was part of a thriving nanufacturing property that served a local need, in fter particularly disastrous fires destroyed much of the Street in the 1860's and 1870's the Town Council ed by by-law that future buildings were to be ucted of brick. In addition, the Wetlands, located on gher ground closer to the northern boundary limit, are sically important and worthy of preservation because small grove of self-propagating walnut trees and three thite) oak trees between 150 to 200 years old.

No.	Photo	Property Address			Du laur	Type of	Cultural Havitage Malue and for Interest	
		Street Number	Street Name	Legal Address	By-law	Building	Cultural Heritage Value and/or Interest	
36		543	Timothy Street (Former Office Specialty)	Lot 16, Plan 81 and Block C, Plan 85	<u>1991-24</u> Feb 4, 1991	Residential (Formerly Commercial/ Industrial)	 Constructed by once the largest producer of wood and steel office furniture and equipment in Canada; the Office Specialty Manufacturing Company. Earliest surviving component of a factory complex, which extended along the railway tracks from Water Street past Timothy Street – an important example of local industrial architecture, enhanced by its Classical façade. 	
37		16580	Yonge Street (Hicksite Burying Ground)	Part Lot 89 and 90, Conc. 1 (formerly Township of King) Part of Lot 89 Con. 1, (formerly in the Township of King) and Part of Lot 90 Con. 1 (formerly in the Township of King) as in 0Y7655 and K12273 save and except R521284 and 1F90 being all of PIN 03626-0088, Town of Newmarket, Regional Municipality of York, known as 16580 Yonge Street.	<u>1985-54</u> May 6, 1985 <u>2008-44</u> June 23, 2008	Institutional (Cemetery)	 Constructed in 1830 by Elias Hicks and his followers who separated from the Orthodox Quakers. Consists of the remains of 73 individuals of Newmarket's early Quaker settlers. 	
38		16780	Yonge Street (Mulock house)	Part of Lot 91, Concession 1, Geographic Township of King, Town of Newmarket, Regional Municipality of York designated as Part 6, Plan 65R-13937, save and except Parts 2 and 3 on Plan 65R-14293.	<u>2003-168</u> Dec 15, 2003	Residential	 Much of the significance of this residence is owing to its famed owner, Sir William Mulock (1843-1944). 2 ½ storey structure on the property is a collection of various architectural styles including both the Ontario Vernacular Georgian and Neo-classical Gothic styles. Steep gable roofs are found throughout the facades containing two dominant unequally pitched roofs on the east elevation. Iconic colonnade veranda wraps around the entire east elevation and one-quarter of the south and north elevations. Elaborate brick work (with projections and patterns) is very ornate, as the variety of window sizes with their double-hung, one-over-one panes and the elaborate gable work on the eaves. 	

Ne	Dhata	Property Address			De laur	Type of	
No.	Photo	Street Number	Street Name	Legal Address	By-law	Building	Cult
39		17030	Yonge Street (Quaker Meeting House)	Part of Lot 92, Conc., 1 of the said Town of Newmarket designated as Parts 3 and 4 on a Plan of Survey deposited in the Registry Office for the Registry Division of York North ((No. 65) as Number 65R-2892.	<u>1994-49</u> April 5, 1994	Institutional	 Historica Architect Built by r Quakers, after 180 Yonge St establish developr Displays decoration The build overlook to the so The Yong by the So First buil (Toronto The Yong surviving example
40		17380	Yonge Street (Crossland House)	Parcel 3-3, Section 65M- 2118, in the Town of Newmarket, in the Regional Municipality of York Part Block 3, Plan 65M-2118, being Part 30 on Plan 65R-12122 in the Town of Newmarket.	<u>1994-50</u> April 5, 1994	Commercial	 Displays 19th cent Built of w The prin A centra in the flo apron, is multi-pa Above the through A single- The strue with insection On the end centre gray finial. All

cal/Architectural – important example of Quaker ecture single storey frame meeting house.

y members of the religious Society of Friends, or rs, who immigrated to Yonge Street from Pennsylvania .800 under the leadership of Timothy Rogers. The Street settlement was the third Quaker community ished in Upper Canada (Ontario) and led to the future opment of the Town of Newmarket.

ys the simplicity of design and the lack of applied ation identified with Quaker architecture.

ilding is set back from the road in a park-like setting oking the Yonge Street Friends Burial Ground directly south.

nge Street Meeting House has been in continuous use Society of Friends for nearly two centuries.

uilding constructed north of the Town of York to) for religious purposes.

nge Street Meeting House is identified as the oldest ng meeting house in the country and as an important le of Quaker architecture in Canada.

vs features of the Gothic Revival and a reminder of the entury development of Yonge Street.

f wood, stone and brick, which is covered in stucco.

ncipal (east) façade is organized into three bays.

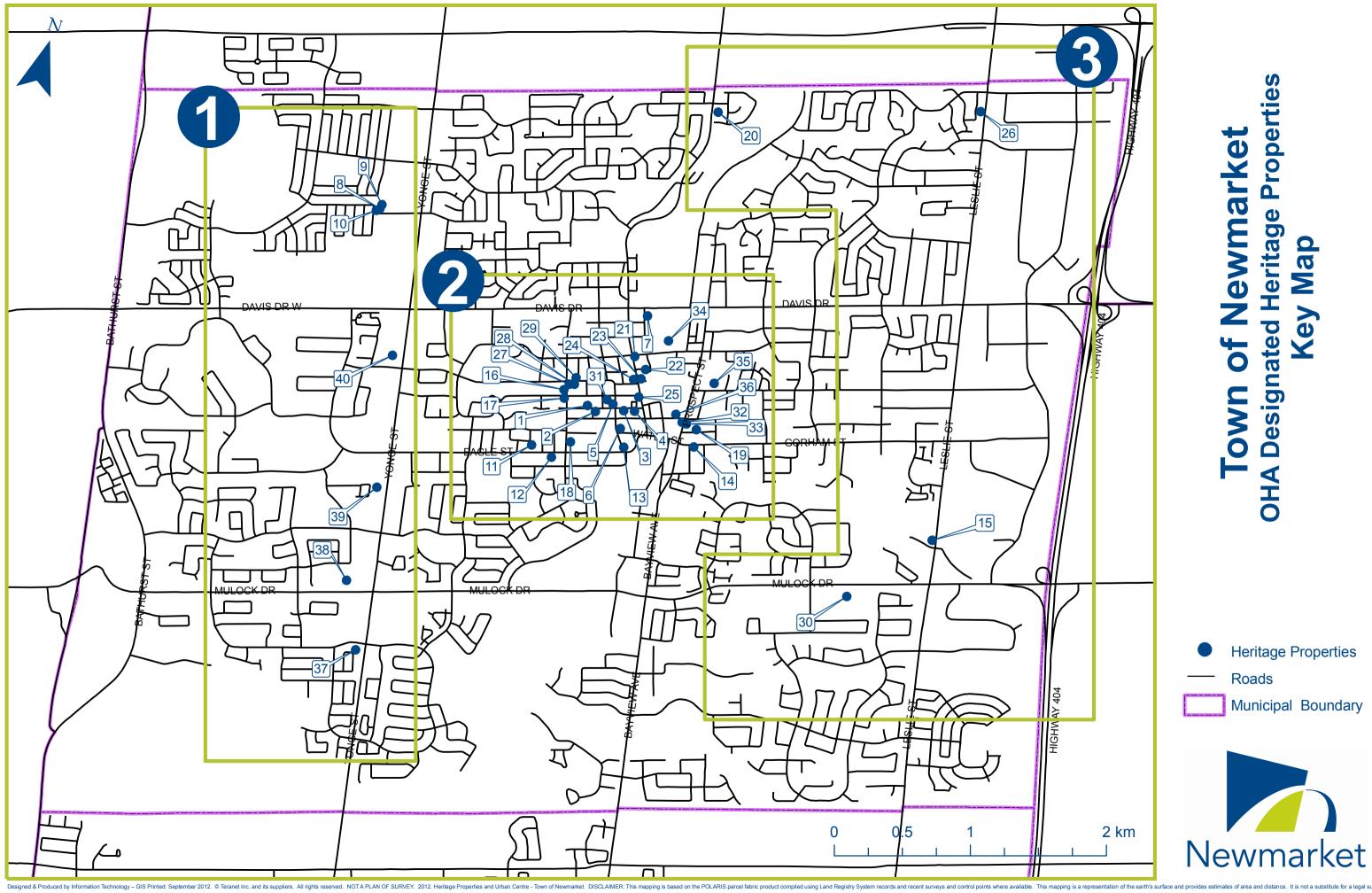
ral entrance in the shape of a Tudor arch is positioned floor. The door, with a glass insert, and a panelled is surmounted by a shaped transom and flanked by paned pointed-arch sidelights.

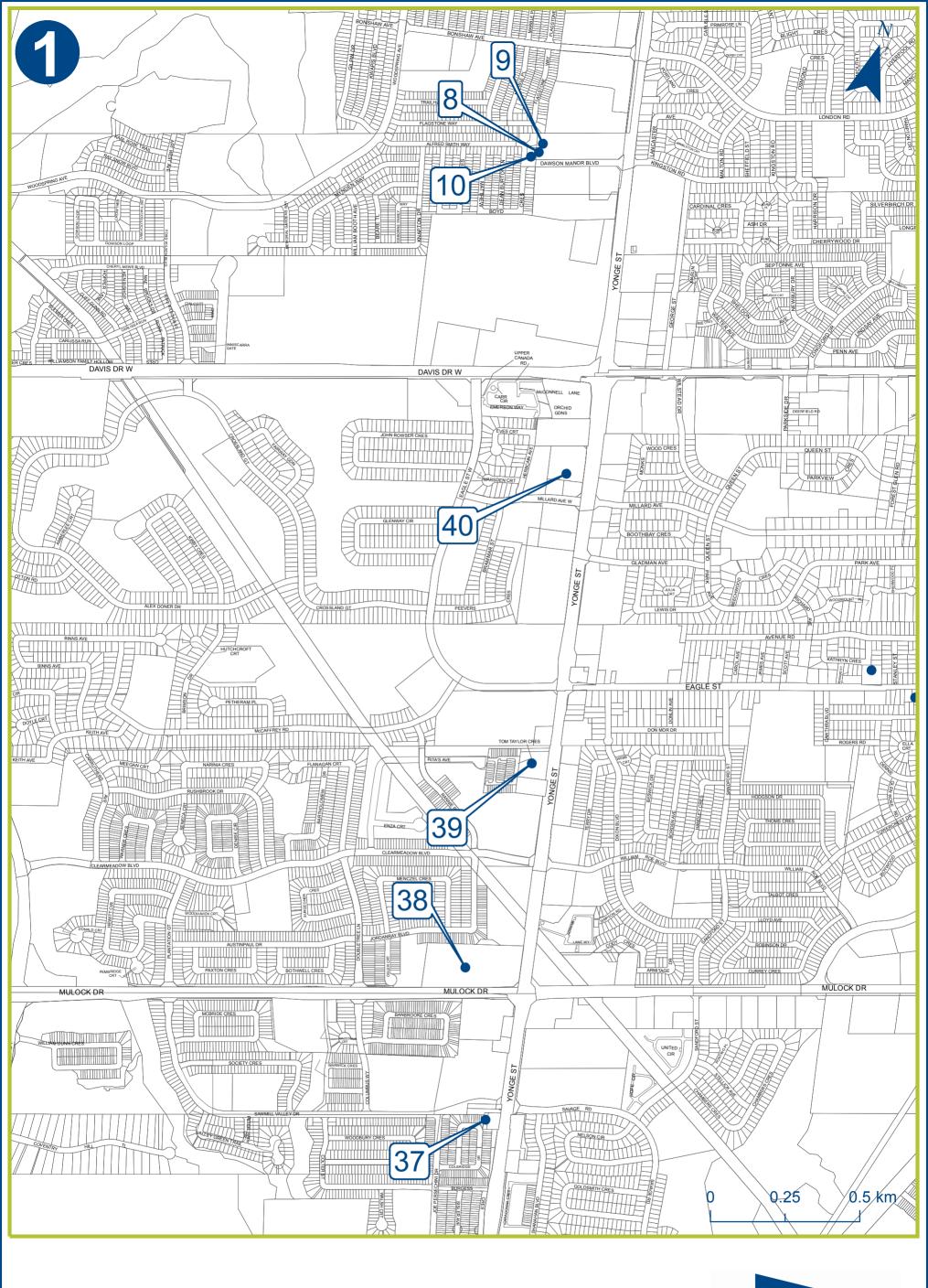
the entry, a balcony with a turned railing is accessed gh a large multi-paned pointed-arch aperture.

e-storey sunporch projects from the south wall.

ucture is covered by a medium-pitched gable roof set chimneys.

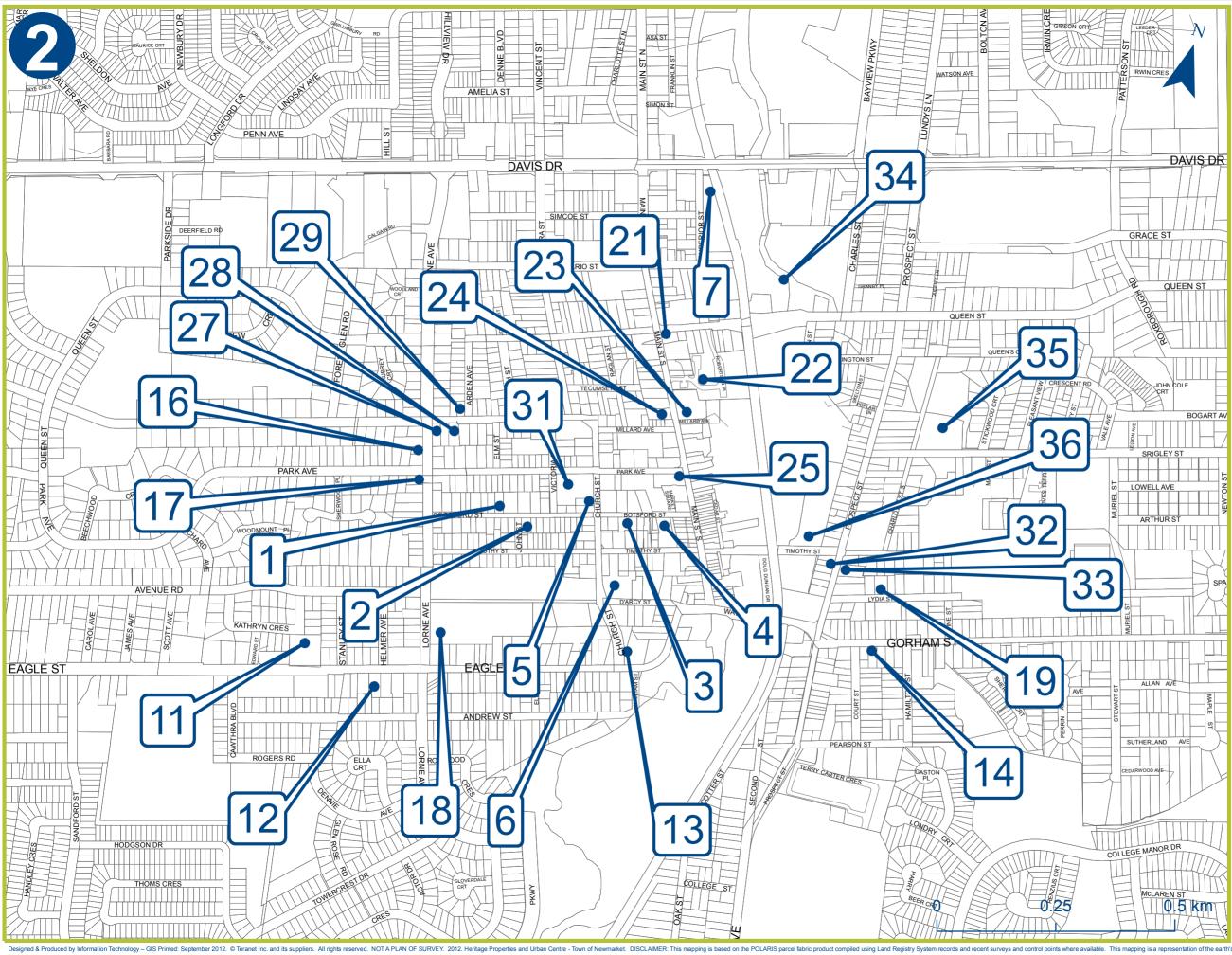
east façade, the roof is marked by three gables; the gable is elevated above the ridge and crowned by a All gables contain decorative woodwork.







Designed & Produced by Information Technology – GIS Printed: September 2012. © Teranet Inc. and its suppliers. All rights reserved. NOT A PLAN OF SURVEY. 2012. Heritage Properties and Urban Centre - Town of Newmarket. DISCLAIMER: This mapping is based on the POLARIS parcel fabric product compiled using Land Registry System records and recent surveys and control points where available. This mapping is a representation of the earth's surface and provides estimates of area and distance. It is not a substitute for a legal survey.



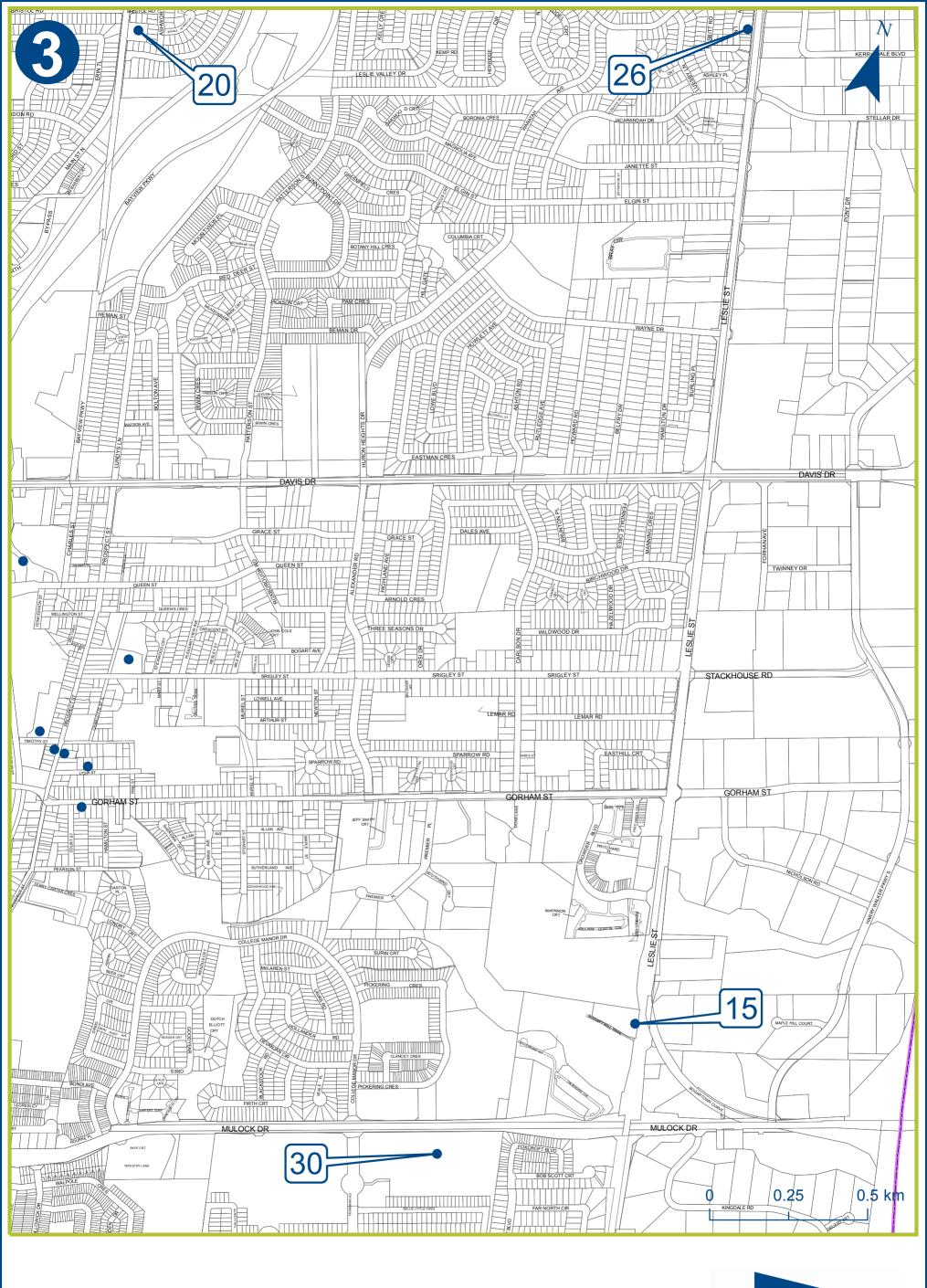
Properties Town of Newmarket OHA Designated Heritage N Map



Heritage Properties Land Parcels Municipal Boundary



pping is a representation of the earth's surface and provides estimates of area and distance. It is not a substitute for a legal survey





Designed & Produced by Information Technology – GIS Printed: September 2012. © Teranet Inc. and its suppliers. All rights reserved. NOT A PLAN OF SURVEY. 2012. Heritage Properties and Urban Centre - Town of Newmarket. DISCLAIMER: This mapping is based on the POLARIS parcel fabric product compiled using Land Registry System records and recent surveys and control points where available. This mapping is a representation of the earth's surface and provides estimates of area and distance. It is not a substitute for a legal survey.